

Property Address/Description: 257 Summer Haven Road, Swannanoa, NC 28778

Owner'sName(s): Julio C. Murillo and Kacee Murillo

North Carolina law <u>N.C.G.S. 47E</u> requires residential property owners to complete this Disclosure Statement and provide it to the buyer prior to any offer to purchase. There are limited exemptions for completing the form, such as new home construction that has never been occupied. Owners are advised to seek legal advice if they believe they are entitled to one of the limited exemptions contained in N.C.G.S. 47E-2.

An owner is required to provide a response to every question by selecting Yes (Y), No (N), No Representation (NR), or Not Applicable (NA). An owner is not required to disclose any of the material facts that have a NR option, even if they have knowledge of them. However, failure to disclose latent (hidden) defects may result in civil liability. The disclosures made in this Disclosure Statement are those of the owner(s), not the owner's broker.

- If an owner selects Y or N, the owner is only obligated to disclose information about which they have actual knowledge. If an owner selects Y in response to any question about a problem, the owner must provide a written explanation or attach a report from an attorney, engineer, contractor, pest control operator, or other expert or public agency describing it.
- If an owner selects N, the owner has no actual knowledge of the topic of the question, including any problem. If the owner selects N and the owner knows there is a problem or that the owner's answer is not correct, the owner may be liable for making an intentional misstatement.
- If an owner selects NR, it could mean that the owner (1) has knowledge of an issue and chooses not to disclose it; or (2) simply does not know.
- $\circ~$ If an owner selects NA, it means the property does not contain a particular item or feature.

For purposes of completing this Disclosure Statement: "Dwelling" means any structure intended for human habitation, "Property" means any structure intended for human habitation and the tract of land, and "Not Applicable" means the item does not apply to the property or exist on the property.

OWNERS: The owner must give a completed and signed Disclosure Statement to the buyer no later than the time the buyer makes an offer to purchase property. If the owner does not, the buyer can, under certain conditions, cancel any resulting contract. An owner is responsible for completing and delivering the Disclosure Statement to the buyer even if the owner is represented in the sale of the property by a licensed real estate broker and the broker must disclose any material facts about the property that the broker knows or reasonably should know, regardless of the owner's response.

The owner should keep a copy signed by the buyer for their records. If something happens to make the Disclosure Statement incorrect or inaccurate (for example, the roof begins to leak), the owner must promptly give the buyer an updated Disclosure Statement or correct the problem. Note that some issues, even if repaired, such as structural issues and fire damage, remain material facts and must be disclosed by a broker even after repairs are made.

BUYERS: The owner's responses contained in this Disclosure Statement are not a warranty and should not be a substitute for conducting a careful and independent evaluation of the property. **Buyers are strongly encouraged to:**

• Carefully review the entire Disclosure Statement.

• Obtain their own inspections from a licensed home inspector and/or other professional.

DO NOT assume that an answer of N or NR is a guarantee of no defect. If an owner selects N, that means the owner has no actual knowledge of any defects. It does not mean that a defect does not exist. If an owner selects NR, it could mean the owner (1) has knowledge of an issue and chooses not to disclose it, or (2) simply does not know.

BROKERS: A licensed real estate broker shall furnish their seller-client with a Disclosure Statement for the seller to complete in connection with the transaction. A broker shall obtain a completed copy of the Disclosure Statement and provide it to their buyer-client to review and sign. All brokers shall (1) review the completed Disclosure Statement to ensure the seller responded to all questions, (2) take reasonable steps to disclose material facts about the property that the broker knows or reasonably should know regardless of the owner's responses or representations, and (3) explain to the buyer that this Disclosure Statement does not replace an inspection and encourage the buyer to protect their interests by having the property fully examined to the buyer's satisfaction.

- Brokers are NOT permitted to complete this Disclosure Statement on behalf of their seller-clients.
- Brokers who own the property may select NR in this Disclosure Statement but are obligated to disclose material facts they know or reasonably should know about the property.

Buyer Initials Buyer Initials		Owner Initials Owner Initials		07/10/24
			7:48 AM EDT	10:46 AM EDT
			dotloop verified	dotloop verified

SECTION A. STRUCTURE/FLOORS/WALLS/CEILING/WINDOW/ROOF

x7

Th T

NID

	Yes	NO	NK
A1. Is the property currently owner-occupied? Date owner acquired the property: 11/2/2020			
If not owner-occupied, how long has it been since the owner occupied the property? <u>N/A</u>			
A2. In what year was the dwelling constructed? 2003			
A3. Have there been any structural additions or other structural or mechanical changes to the dwelling(s)?			
A4. The dwelling's exterior walls are made of what type of material? (Check all that apply) Brick Veneer Vinyl Stone Fiber Cement Synthetic Stucco Composition/Hardboard			
Concrete Aluminum Wood Asbestos Other:			
A5. In what year was the dwelling's roof covering installed? Unsure			
A6. Is there a leakage or other problem with the dwelling's roof or related existing damage?	\bigcirc		\bigcirc
A7. Is there water seepage, leakage, dampness, or standing water in the dwelling's basement, crawl space, or slab?			
A8. Is there an infestation present in the dwelling or damage from past infestations of wood destroying insects or organisms that has not been repaired?			
A9. Is there a problem, malfunction, or defect with the dwelling's:			
NA Yes No NR NA Yes No NR NA Yes	No N	R	
Foundation 🗋 🖸 🗭 🗂 Windows 📋 🗍 🗭 🗍 Attached Garage 📋 🗍		<u></u>	
Slab 🗋 🖸 🔽 🗋 Doors 🗋 🗖 🔽 🗍 Fireplace/Chimney 🗋 🗍			
Patio Pa		Ĩ	
Floors D Deck D C Other: NA		ב	

Explanations for questions in Section A (identify the specific question for each explanation):

Owner Initials

07/11/2

7:48 AM EDT 10:46 AM EDT dotloop verified dotloop verified

Buyer Initials

NA **SECTION B.**

HVAC/ELECTRICAL

	Yes	No	NK
B1. Is there a problem, malfunction, or defect with the dwelling's electrical system (outlets, wiring, panels, switches, fixtures, generator, etc.)?			
B2. Is there a problem, malfunction, or defect with the dwelling's heating and/or air conditioning?			
B3. What is the dwelling's heat source? (Check all that apply; indicate the year of each system manufacture)			
Furnace [# of units] Year: Z # of units] Year: 2003			
Baseboard [# of bedrooms with units] Year: Other:Year:			
Buyer Initials Owner Initials Owner Initials Owner Initials			4.22

	Yes	No	NR
B4. What is the dwelling's cooling source? (Check all that apply; indicate the year of each system			\square
manufacture)			
Central Forced Air: Year: 2003 Wall/Windows Unit(s): Year: Year:			
Other:Year:			
B5. What is the dwelling's fuel source? (Check all that apply)			\bigcirc
Electricity Natural Gas Solar Propane Oil Other:			
Explanations for questions in Section B (identify the specific question for each explanation):			
NA			
SECTION C.]
PLUMBING/WATER SUPPLY/SEWER/SEPTIC	Yes	No	NR
	168	INU	
C1. What is the dwelling's water supply source? (Check all that apply) City/County Shared well Community System Private well Other:			
If the dwelling's water supply source is supplied by a private well, identify whether the private well			
has been tested for: (Check all that apply).			
Quality Pressure Quantity If the dwelling's water source is supplied by a private well, what was the date of the last water			
quality/quantity test? 1/11/23			
C2. The dwelling's water pipes are made of what type of material? (Check all that apply) Copper Calvanized Plastic Polybutylene Other:			
C3. What is the dwelling's water heater fuel source? (Check all that apply; indicate the year of each system manufacture) Gas: Electric: On demand Solar: Other: Standard			
C4. What is the dwelling's sewage disposal system? (Check all that apply)			\bigcirc
Septic tank with pump Community system Septic tank			C
Connected to City/County System			
Straight pipe (wastewater does not go into a septic or other sewer system) *Note: Use of this type of system violates State Law.			
If the dwelling is serviced by a septic system, how many bedrooms are allowed by the septic system			
permit? No Records Available			
Date the septic system was last pumped: 2021			
C5. Is there a problem, malfunction, or defect with the dwelling's:	.		
NA Yes No NR NA Yes	_	NR	
Septic system \square \square \square \square \square Plumbing system (pipes, fixtures, water heater, etc.) \square \square		U A	
Sewer system I I I Water supply (water quality, quantity, or pressure)			
Explanations for questions in Section C (identify the specific question for each explanation):			
NA			

 JOH
 KIM

 07/11/24
 07/10/24

 7:48 AM EDT
 10:46 AM EDT

 dotloop verified
 dotloop verified

SECTION D. FIXTURES/APPLIANCES

FIXTURES/APPLIANCES			
	Yes	No	NR
D1. Is the dwelling equipped with an elevator system? If yes, when was it last inspected? <u>NA</u> Date of last maintenance service: <u>NA</u>			
D2. Is there a problem, malfunction, or defect with the dwelling's:			
NA Yes No NR NA Yes No NR NA Yes No NR	NA	Yes No	NR
Attic fan, exhaust fan, ceiling fan			
Elevator system or component Pool/hot tub /spa Contend Securit System Securit			\checkmark
Appliances to be conveyed TV cable wiring TV cable wiring or satellite dish			\checkmark
Explanations for questions in Section D (identify the specific question for each explanation):		-	
NA SECTION E			
SECTION E. LAND/ZONING			
	Yes	No	NR
E1. Is there a problem, malfunction, or defect with the drainage, grading, or soil stability of the property?			
E2. Is the property in violation of any local zoning ordinances, restrictive covenants, or local land-use restrictions (including setback requirements?)			
E3. Is the property in violation of any building codes (including the failure to obtain required permits for room additions or other changes/improvements)?			
E4. Is the property subject to any utility or other easements, shared driveways, party walls, encroachments from or on adjacent property, or other land use restrictions?			
E5. Does the property abut or adjoin any private road(s) or street(s)?			
E6. If there is a private road or street adjoining the property, are there any owners' association or maintenance agreements dealing with the maintenance of the road or street? \mathbf{M}_{NA}			
Explanations for questions in Section E (identify the specific question for each explanation):			
NA			

SECTION F. ENVIRONMENTAL/FLOODING

Yes No NR

 $\mathbf{\nabla}$

 (\Box)

F1. Is there hazardous or toxic substance, material, or product (such as asbestos, formaldehyde, radon gas, methane gas, lead-based paint) that exceed government safety standards located on or which otherwise affect the property?

Buyer Initials Buyer Initials



	Yes	No	NR
F2. Is there an environmental monitoring or mitigation device or system located on the property?			
F3. Is there debris (whether buried or covered), an underground storage tank, or an environmentally hazardous condition (such as contaminated soil or water or other environmental contamination) located on or which otherwise affect the property?			
F4. Is there any noise, odor, smoke, etc., from commercial, industrial, or military sources that affects the property?			
F5. Is the property located in a federal or other designated flood hazard zone?			
F6. Has the property experienced damage due to flooding, water seepage, or pooled water attributable to a natural event such as heavy rainfall, coastal storm surge, tidal inundation, or river overflow?			
F7. Have you ever filed a claim for flood damage to the property with any insurance provider, including the National Flood Insurance Program?			
F8. Is there a current flood insurance policy covering the property?			
F9. Have you received assistance from FEMA, U.S. Small Business Administration, or any other federal disaster flood assistance for flood damage to the property?			
F10. Is there a flood or FEMA elevation certificate for the property?			

NOTE: An existing flood insurance policy may be assignable to a buyer at a lesser premium than a new policy. For properties that have received disaster assistance, the requirement to obtain flood insurance passes down to all future owners. Failure to obtain flood insurance can result in an owner being ineligible for future assistance.

Explanations for questions in Section F (identify the specific question for each explanation):

SECTION G. MISCELLANEOUS

	Yes	No	NR
G1. Is the property subject to any lawsuits, foreclosures, bankruptcy, judgments, tax liens, proposed assessments, mechanics' liens, materialmens' liens, or notices from any governmental agency that could affect title to the property?			
G2. Is the property subject to a lease or rental agreement?			Million Contraction Contractio
G3. Is the property subject to covenants, conditions, or restrictions or to governing documents separate from an owners' association that impose various mandatory covenants, conditions, and or restrictions upon the lot or unit?			dotloop verified

Explanations for question in Section G (identify the specific question for each explanation):

NA

NA

Buyer Initials Buyer Initials



NA

SECTION H. OWNERS'ASSOCIATION DISCLOSURE

If you answer 'Yes' to question H1, you must complete the remaining questions in Section H. If you answered 'No' or 'No Representation' to question H1, you do not need to answer the remaining questions in Section H.

	Yes	No	NR
H1. Is the property subject to regulation by one or more owners' association(s) including, but not limited to, obligations to pay regular assessments or dues and special assessments? If "yes," please provide the information requested below as to each owners' association to which the property is subject [insert N/A into any blank that does not apply]: a. (specify name) <u>NA</u> whose regular assessments ("dues") are <u>\$NA</u> per <u>NA</u> . The name, address, telephone number, and website of the president of the owners' association or the association manager are: <u>NA</u>			
b. (specify name) <u>NA</u> whose regular assessments ("dues") are			
 <u>NA</u> per <u>NA</u> The name, address, telephone number, and website of the president of the owners' association or the association manager are: <u>NA</u> c. Are there any changes to dues, fees, or special assessment which have been duly approved and to which the lot is subject? If "yes," state the nature and amount of the dues, fees, or special assessments to which the property is subject: <u>NA</u> 			
H2. Is there any fee charged by the association or by the association's management company in connection with the conveyance or transfer of the lot or property to a new owner? If "yes," state the amount of the fees: <u>NA</u>			
H3. Is there any unsatisfied judgment against, pending lawsuit, or existing or alleged violation of the association's governing documents involving the property? If "yes," state the nature of each pending lawsuit, unsatisfied judgment, or existing or alleged violation:			
H4. Is there any unsatisfied judgment or pending lawsuits against the association? If "yes," state the nature of each unsatisfied judgment or pending lawsuit:			

Explanations for questions in Section H (identify the specific question for each explanation):

Owner(s) acknowledge(s) having reviewed this Disclosure Statement before signing and that all information is true and
correct to the best of their knowledge as of the date signed.

Owner Signature:	Julio C. Murillo	dotloop verified 07/11/24 7:48 AM EDT M5O2-CP6Y-GEBJ-NMW7	Date 7/10/2024
Owner Signature:	Kacee Murillo	dotloop verified 07/10/24 10:46 AM EDT VXK5-ZHCD-IW6W-UZXZ	Date 7/10/2024

Buyers(s) acknowledge(s) receipt of a copy of this Disclosure Statement and that they have reviewed it before signing.

Buyer Signature:	Date
Buyer Signature:	Date REC



STATE OF NORTH CAROLINA MINERAL AND OIL AND GAS RIGHTS MANDATORY DISCLOSURE STATEMENT

Instructions to Property Owners

- 1. The Residential Property Disclosure Act (G.S. 47E) ("Disclosure Act") requires owners of certain residential real estate such as singlefamily homes, individual condominiums, townhouses, and the like, and buildings with up to four dwelling units, to furnish purchasers a Mineral and Oil and Gas Rights Disclosure Statement ("Disclosure Statement"). This form is the only one approved for this purpose.
- 2. A disclosure statement is not required for some transactions. For a complete list of exemptions, see G.S. 47E-2(a). <u>A DISCLOSURE STATEMENT IS REQUIRED FOR THE TRANSFERS IDENTIFIED IN G.S. 47E-2(b)</u>, including transfers involving the first sale of a dwelling never inhabited, lease with option to purchase contracts where the lessee occupies or intends to occupy the dwelling, and transfers between parties when both parties agree not to provide the Residential Property and Owner's Association Disclosure Statement.
- 3. You must respond to each of the following by placing a check $\sqrt{1}$ in the appropriate box.

MINERAL AND OIL AND GAS RIGHTS DISCLOSURE

Mineral rights and/or oil and gas rights can be severed from the title to real property by conveyance (deed) of the mineral rights and/or oil and gas rights from the owner or by reservation of the mineral rights and/or oil and gas rights by the owner. If mineral rights and/or oil and gas rights are or will be severed from the property, the owner of those rights may have the perpetual right to drill, mine, explore, and remove any of the subsurface mineral and/or oil or gas resources on or from the property either directly from the surface of the property or from a nearby location. With regard to the severance of mineral rights and/or oil and gas rights, Seller makes the following disclosures:

		Yes	No	No Representation
Buyer Initials	1. Mineral rights were severed from the property by a previous owner.			
Buyer Initials	2. Seller has severed the mineral rights from the property.			
Buyer Initials	3. Seller intends to sever the mineral rights from the property prior to transfer of title to the Buyer.			
Buyer Initials	4. Oil and gas rights were severed from the property by a previous owner.			
Buyer Initials	5. Seller has severed the oil and gas rights from the property.			
Buyer Initials	6. Seller intends to sever the oil and gas rights from the property prior to transfer of title to Buyer.			

Note to Purchasers

If the owner does not give you a Mineral and Oil and Gas Rights Disclosure Statement by the time you make your offer to purchase the property, or exercise an option to purchase the property pursuant to a lease with an option to purchase, you may under certain conditions cancel any resulting contract without penalty to you as the purchaser. To cancel the contract, you must personally deliver or mail written notice of your decision to cancel to the owner or the owner's agent within three calendar days following your receipt of this Disclosure Statement, or three calendar days following the date of the contract, whichever occurs first. However, in no event does the Disclosure Act permit you to cancel a contract after settlement of the transaction or (in the case of a sale or exchange) after you have occupied the property, whichever occurs first.

Property Address: 257 Summer Haven Road, Swannanoa, NC 28778

Owner's Name(s):Julio C. Murillo and Kacee Murillo

Owner(s) acknowledge having examined this Disclosure Statement before signing and that all information is true and correct as of the date signed.

Owner Signature:	Julio C. Murillo	dotloop verified 06/28/24 2:31 PM EDT UFVG-SAPP-086C-I1VL	Date	
Owner Signature:		dotloop verified 06/28/24 2:35 PM EDT LGPP-SV94-D9G4-FR43	Date	
Dunchacon(c) achino	aulada maggint of a construct this Disclosume Stateman	+ +hat +han have marrie	mad it	before cigning, that they understand

Purchaser(s) acknowledge receipt of a copy of this Disclosure Statement; that they have examined it before signing; that they understand that this is not a warranty by owner or owner's agent; and that the representations are made by the owner and not the owner's agent(s) or subagent(s).

Purchaser Signature:	Date_	
Purchaser Signature:	Date_	

Looking Glass Realty Regional Acknowledgement Form

Property Address: 257 Summer Haven Road, Swannanoa, NC 28778

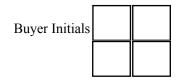
Seller: Julio C. Murillo and Kacee Murillo


Buyer:

1. AREA REGIONAL AIRPORTS: Buyer acknowledges awareness of and possible noise associated with area regional airports and air traffic. Many types of aircraft operate from these airports with varying traffic patterns. Buyer may desire to contact these regional airports to inquire into flight patterns and any other concerns Buyer may have regarding the airports. The main regional airports are:

Asheville Regional Airport	Hendersonville Airport	Transylvania County Airport	Greenville-Spartanburg International Airport
Mailing Address: P.O. Box 817 Fletcher, NC 28732	Mailing Address: 1232 Shepherd Street Hendersonville, NC 28792	Mailing Address: P.O. Box 1390 Etowah, NC 28729	Mailing Address: 2000 GSP Drive Suite 1 Greer, SC 29651
828-684-2226	828-693-1897	828-877-5801	864-877-7426
Physical Address: 61 Terminal Drive Fletcher, NC 28732	Physical Address: 1232 Shepherd Street Hendersonville, NC 28792	Physical Address: 5436 Old Hendersonville Hwy Pisgah Forest, NC 28768	Physical Address: 2000 GSP Drive Greer, SC 29651

- 2. MISSION HOSPITAL HELICOPTER: Buyer acknowledges awareness of and possible noise associated with the helicopter serving Mission Hospital, which is located between Biltmore Ave. and McDowell St. in Asheville. Buyer may wish to contact Mission Hospital at 828-213-1111 to inquire into the flight patterns and any other matter and concerns which Buyer may have as to the helicopter service and how it affects this property.
- 3. INTERSTATES, ROADWAYS AND RAILROADS: Buyer acknowledges awareness of possible noise associated with road traffic and trains traveling through Western North Carolina. Buyer is advised to seek out information from the North Carolina Department of Transportation (<u>https://www.ncdot.gov/Pages/default.aspx</u>) or other governmental bodies controlling traffic, traffic patterns, pending road projects or train tracks that might adversely affect the property being purchased.
- 4. LAND USE ORDINANCES: Buyer acknowledges the awareness of local, incorporated municipalities, county, state, and governmental laws, ordinances and regulations that may affect Buyer's intended use or development of the subject property. Buyer's agent may assist in providing resources available for obtaining relevant information regarding such, however, Buyer solely accepts responsibility for investigation and verification of any and all issues related to compliance with any such ordinances or regulations relative to environmental, zoning, subdivision, occupancy, use, construction or development of the property which may affect Buyer's intended use or development of the property.

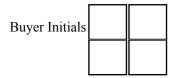




- 5. FUTURE DEVELOPMENT: Buyer acknowledges awareness of the possibility of construction and possible effects associated with future development, including both new construction and renovation activity. Such development may result in increased pedestrian and vehicular traffic, noise, dust, dangers, annoyances, impacts on view corridors and similar effects, both expected and unexpected, and may disturb or disrupt Buyer's use and enjoyment of the Property. Buyer is encouraged to contact the planning department of the jurisdiction where the Property is located to inquire into any proposed development that might affect Buyer's interest in the Property. Buyer should also investigate contemplated development projects that are not yet in the application process by researching local media, including print newspapers, television and web-based publications.
- 6. STEEP SLOPE: Buyer acknowledges that local municipalities regulate the building and subdivision of steep slopes in Western North Carolina. Regulations include limits to grading, disturbances, and requirements for geotechnical engineer reports, amount of impervious surface that can be created, density limits, and subdivision restrictions. Buyer is advised to check with the planning department of the governmental jurisdiction in which the property is located to see of the property is restricted by steep slope regulations.
- 7. REGISTERED ENVIRONMENTAL SITE: The Property may be bordered by or located near a site that is recognized as having environmental contamination or concerns, or is subject to investigation, administrative action, or remedial measures taken by the Environmental Protection Agency (EPA), the North Carolina Department of Environmental Quality (NC DEQ), or other governmental agencies. It is Buyer's sole responsibility to investigate to its satisfaction any and all concerns it may have regarding this issue. Brokers associated with this transaction make no representation as to the characteristics and conditions of the property, any improvements to the property, or with respect to any active or inactive investigations, any action by the EPA, NC DEQ, or any other governmental agency.

Possible sources of information concerning registered environmental sites are the following: a. EPA Superfund Sites: https://www.epa.gov/superfund/search-superfund-sites-where-you-live

- a. EPA Supertund Sites: <u>https://www.epa.gov/supertund/search-supertund-sites-where-you-i</u>
- b. EPA Toxics Release Inventory Program: <u>https://www.epa.gov/toxics-release-inventory-tri-program</u>
- c. NC DEQ Brownfields Project Inventory: <u>https://www.deq.nc.gov/about/divisions/waste-management/science-data-and-reports/gis-maps/brownfields-projects-map-inventory-and-document-download</u>
- 8. GEOGRAPHIC INFORMATION SYSTEMS (GIS): Buyer should use county GIS as an additional resource to investigate the condition of the Property, including issues related to flood plains, zoning, topography, among many others. Buyer should be aware that the boundary lines depicted on GIS are not guaranteed to be accurate and are not a good substitute for a survey. Looking Glass Realty always recommends that Buyer obtain a new survey performed by a licensed surveyor. The county GIS can be found at the following web addresses:
 - a. Buncombe County: <u>https://www.buncombecounty.org/Governing/Depts/GIS/Default.aspx</u>
 - b. Henderson County: https://www.hendersoncountync.gov/gis
 - c. Polk County: <u>https://www.polknc.gov/quick_links/gomaps_gis/index.php</u>
 - d. Rutherford County: https://www.rutherfordcountync.gov/departments/planning/gis.php
 - e. Transylvania County: <u>https://gis.transylvaniacounty.org/portal/apps/sites/#/transylvania-county-hub-site</u>





- 9. MEGAN'S LAW: Buyer should exercise whatever due diligence Buyer deems necessary with respect to information on any sexual offenders registered under Chapter 14 of the North Carolina General Statutes (NCGS §14-208.5 et seq.). Such information may be obtained by contacting the local Sheriff's department or at <u>https://www.ncsbi.gov/Services/Sex-Offender-Registry.aspx</u>.
- 10. WIRE FRAUD DISCLOSURE: Buyer and Seller acknowledge awareness of possible wire fraud. Never trust wiring instructions sent via email from anyone. Always independently confirm wiring instructions in person or via telephone to a trusted and verified phone number.

Buyer's investigation into matters outlined above shall be completed prior to the expiration of the Due Diligence Period, as defined in the attached Offer to Purchase and Contract. CLOSING SHALL CONSTITUTE BUYER'S ACCEPTANCE OF THE PROVISIONS, AND ALL OTHER CONDITIONS OF THE PROPERTY. Buyer and Seller hereby agree to indemnify and hold harmless Looking Glass Realty, LLC, its agents and assigns, from and against any and all liability, claim, loss, damage, suit or expense that Looking Glass Realty, LLC, its agents and assigns, may incur as a result of Buyer's and Seller's use of any of the listed disclosures.

In the event of any conflict between this Addendum and the attached Offer to Purchase and Contract, the terms of this Addendum shall control.

Buyer:	Seller: Julio C. Murillo dotoop verified 07/02/24 11:07 PP QMN7-4AMM-8TP	Λ EDT NN-YBBI
Buyer:	Seller: Kacee Murillo dottoop verified 06/28/24 2:29 PM VUEM-12A2 2000	
Buyer:	Seller:	
Buyer:	Seller:	
ENTITY BUYER:	ENTITY SELLER:	
Name of Entity	Name of Entity	
By: Name: Title:	By: Name: Title:	