

Buncombe County Assessment Property Record Search

965744402800000 356 A OAKVIEW PARK RD INOCHKINA ANNA 356 OAKVIEW PARK RD, ASHEVILLE, NC, 28803 Total Appraised Value \$168,500

KEY INFORMATION

Zoning	R-3	Neighborhood	RЗМА		
Land Use Code	MULTIPLE RES	Municipality	-		
Fire District	FRE	Special District	-		
Present Use	-				
Appraisal Area	Brad Steinbeck (828) 250-4966 brad.steinbeck@buncombecounty.org				
Exemption	-				
Legal Description	Deed Date: 01/02/2014 Deed: 5176-1531 Subdiv: HARROW Block: Lot: 1 & 2 Section: Plat: 0141-0057				
Plat Reference	<u>141-57</u>				

ASSESSMENT DETAILS

Land Value	\$59,400
Building Value	\$99,600
Features	\$9,500
Total Appraised Value	\$168,500
Deferred Value	\$0
Exempt Value	\$0
Total Taxable Value	\$168,500

LAND INFORMATION

ZONING	LAND USE CODE	SIZE	NEIGHBORHOOD	ASSESSED VALUE	FLOODPLAIN
RESIDENTIAL	MULTIPLE RES	0.27 acres	R3MA	\$59,400	NO

BUILDING INFORMATION

IS THE BUILDING INFORMATION ON YOUR PROPERTY RECORD CARD CORRECT?

Please confirm that the information below is correct for all buildings, via the 'Confirm property record card data is correct' button. If any of the information is incorrect on any building please report the changes via the 'I want to update my property record' button for the building that needs to be updated.

Confirm Property Record Card Data is correct.

BUILDING(S)

BUILDING (1)

Quality	FAIR	Condition	UNSOUND
Building Type	1 STORY CONVENTIONAL	Year Built	1952
Full Baths	1	Half Baths	0
Fireplaces	1	Story	1.00
Heat Type	HEAT NO A/C	Green Certification	-
Style	1 STORY CONVENTIONAL	Total Finished Area	1050
Bedrooms	3	Deck	0
Patio	0	Carport	0
Garage	0	Utility	0
Unfinished Basement	0	Finished Basement	0
Porch	0	Building Value	\$0

BUILDING (2)

FEATURES

TYPE	YEAR BUILT	QUANTITY	SIZE	ASSESSED VALUE
GARAGE	2003	1	510 sqft	\$9,500

TRANSFER HISTORY

TRANSFER DATE	TRANSACTION PRICE	VALID SALE	BOOK / PAGE	DEED INSTRUMENT
No items to display				

VALUE CHANGE HISTORY

DATE OF VALUE CHANGE	EFFECTIVE TAX YEAR	REASON FOR CHANGE	LAND VALUE	BUILDING VALUE	FEATURES VALUE	NEW VALUE
2015-03-06 00:00:00	2015	RESULT OF LAND MERGE	\$28,000	\$148,100	\$11,100	\$187,200
2015-05-08 00:00:00	2015	HEARING WITH DECREASE	\$28,000	\$112,100	\$11,100	\$151,200
2016-03-04 00:00:00	2016	GENERAL PARCEL REVIEW	\$28,000	\$93,900	\$8,400	\$130,300
2017-01-27 00:00:00	2017	RAPP REAPPRAISAL NOTICE	\$45,400	\$76,000	\$11,000	\$132,400
2021-02-01 00:00:00	2021	RAPP REAPPRAISAL NOTICE	\$59,400	\$99,600	\$9,500	\$168,500

RECENT PERMIT ACTIVITY

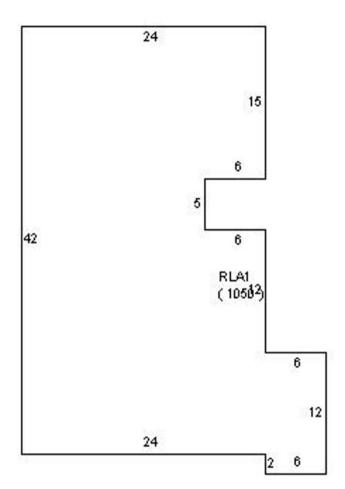
PERMIT DATE	PERMIT TYPE	PERMIT STATUS


No items to display

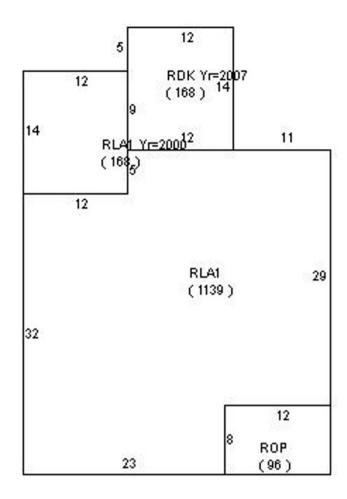
APPEALS

No recent appeal information









Data last updated: 02/29/2024